VIRGINIA SALTWATER RECREATIONAL FISHING DEVELOPMENT FUND SUMMARY PROJECT APPLICATION

Please complete all fields. This page should be used as a coversheet for a detailed application.

NAME AND ADDRESS OF APPLICANT: Town of Colonial Beach 315 Douglas Avenue Colonial Beach, VA 22443	PROJECT LEADER (name, phone, email): Brendan McHugh 804-224-7506 bmchugh@colonialbeachva.net	
DESCRIPTIVE TITLE OF EVENT: Colonial Beach Public Boat Ramp	PROJECT LOCATION: Monroe Bay Avenue, Town of Colonial Beach (Maps and details attached)	
BRIEF PROJECT SUMMARY: (include a detailed To repair the Public Boat Ramp in the Town of	· · · · · · · · · · · · · · · · · · ·	
EXPECTED BENEFITS: (Describe how your project directly benefits the average Virginia recreational angler) To provide free boat access to many anglers stretching from Washington D.C. to Richmond, VA		
SUMMARY COSTS: (Please attach a detailed budget including all sources of recipient funding)		
SUMMARY COSTS \$159,500		

^{*}This form alone does not constitute a complete application, see application instructions or contact Alicia Nelson at 757-247-8155 or alicia.nelson@mrc.virginia.gov

Requested VMRC	Funding:	119,625
Recipient Funding	;:	\$39,875
Total Costs:	\$159,500	

Brendan McHugh, CZA
Planning and Zoning Administrator
Department of Planning & Community
Development
315 Douglas Avenue
Colonial Beach, VA 22443
(804) 224-7506
bmchugh@colonialbeachva.net



December 23, 2015

Virginia Marine Resources Commission Attention: Alecia Nelson RFAB Grant Program 2600 Washington Avenue, Third Floor Newport News, VA 23607 FAX (757) 247-2002

VIRGINIA SALTWATER RECREATIONAL FISHING DEVELOPMENT FUND SUMMARY PROJECT APPLICATION WITH AMENDMENTS

Colonial Beach is a quaint Town of 3,500 people located in Westmoreland County on the Potomac River. Approximately 75% of Colonial Beach is surrounded by water. The Colonial Beach Public Boat Ramp is in need of an urgent replacement as the ramp and tending piers are deteriorating making it unsafe to use. This is the only Public Boat ramp in the Town of Colonial Beach and is currently closed to the public because of these unsafe conditions. This resource needs to be mended as soon as possible as water based tourism and lifestyle are the livelihood and an economic driver of Colonial Beach.

The repair of the boat ramp has been in the Colonial Beach Comprehensive Plan since 2009. It has also been on the Town's Capital Improvement Plan for many years. The Town Council of Colonial Beach recently created a list of priorities for the Town in which the Public Boat Ramp repair is at the top of the list. The Town Council would like to have the ramp fixed by the Spring/Summer of 2016, however if funds are awarded, the Town may postpone the repairs to be coordinated with the fund schedule.


Recreational fishing is a very popular sport among many Colonial Beach visitors and residents. The Department of Game and Inland Fisheries reported that 245 fishing licenses were purchased in Westmoreland County last year alone. An estimated 10,000 people use the boat ramp annually. People come from as far north as Washington D.C. and as far South as Richmond, VA to use it.

IF funds are awarded to the Town, the following would be the estimated schedule based on the Recreational Fishing Advisory Board Schedule*:

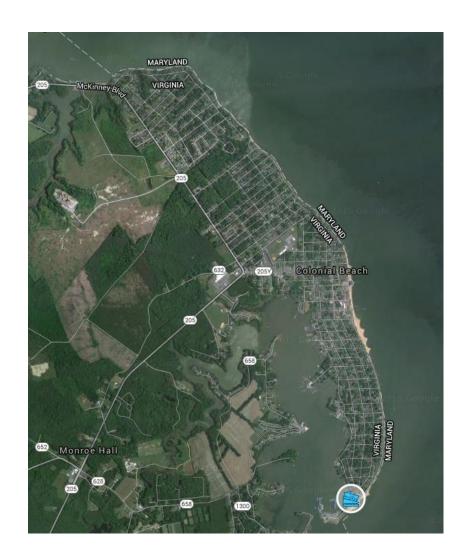
- May 2016-Awards funded
- June/July 2016-Town holds proper Public Meetings to accept funds
- August/September 2016-Town acquires engineer for design phase
- October/November 2016-Design Phase complete including all required application approvals (Federal, State and Local)
- November/December 2016- Town begins construction phase
- January-March 2017-Boat Ramp repairs complete

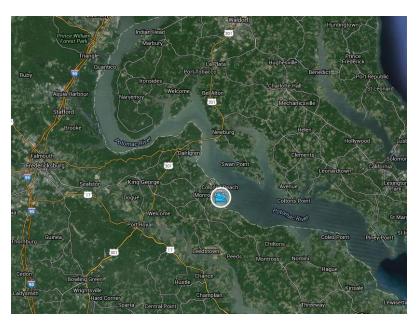
The Planning and Zoning Administrator as well as the Director of Public Works will manage this project.

The location of the Public Boat Ramp is on "The Point" in the Town of Colonial Beach adjacent to Castlewood Park on Monroe Bay. (See maps and pictures below)



^{*}These dates may change based on bidding and advertising requirements







The estimated cost of the project is as follows:

Design Services to include site work, conceptual project drawings, possible revisions and resubmissions, completion of all the necessary federal, state and local permit applications, and all final submissions- \$5,000

Construction Services to include the replacement of the entire boat ramp including tending piers. Estimate also includes land disturbance and dredging (if required)- \$140,000

The Town estimates that the total cost to replace the ramp is \$159,500.00 which includes a 1.1 contingency rate.

The Town will match 25% of the total \$159,500.00 at \$39,875.00 in cash.